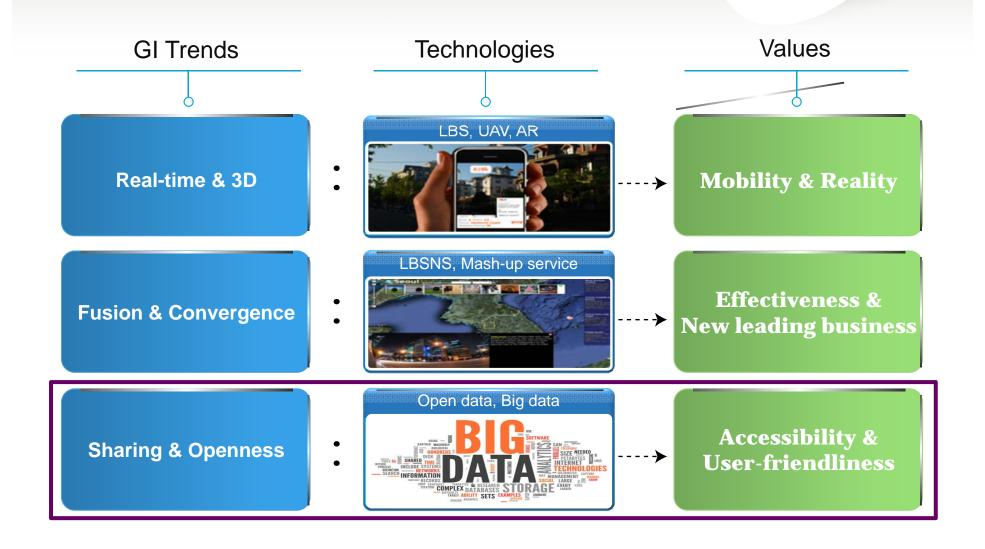


Sanghoon Lee, Ph.D.

Deputy Director National Geographic Information Institute(NGII) Republic of Korea

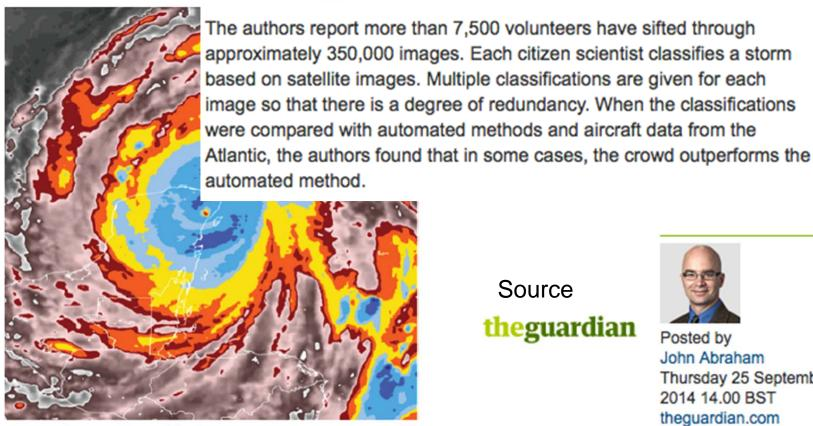
Emerging trends in GI



Measuring from the Public

Citizen scientists classify storms for the Cyclone Center

Massive crowdsourced identifications of cyclones are helping scientists classify storms



Cyclone Gilbert, September 14, 1988 top-of-cloud temperatures.

Source theguardian



Posted by John Abraham Thursday 25 September 2014 14.00 BST theguardian.com Jump to comments

Volunteered Movement in Korea

Saemaeul Movement for rural small villiage

- Rapidly industrialising, but the small villages in poverty.
- Slogan: Diligence, Self-helping and collaboration
- Encourage community members to participate in the devel opment process





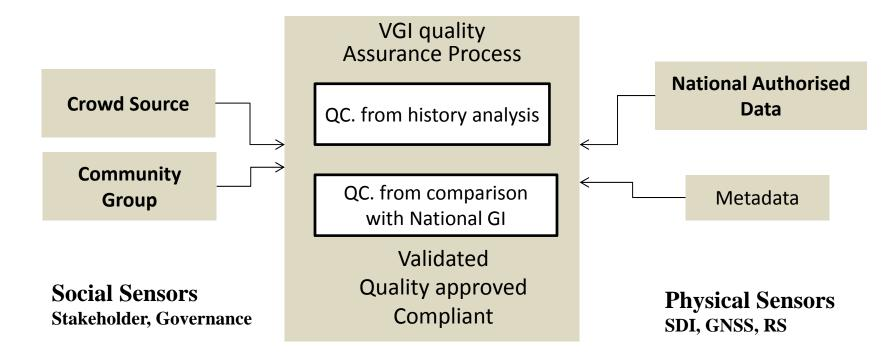
WHAT TO DO?

- 1. Understand from citizen's geospatial experi ences and expectations
- 2. Raise geospatial awareness capacity in the community and society
- 3. Stimulate stakeholder groups' participation in societal decisions
- 4. Provide a transparent link between citizens and the decision-making process

VGI & Quality Assurance

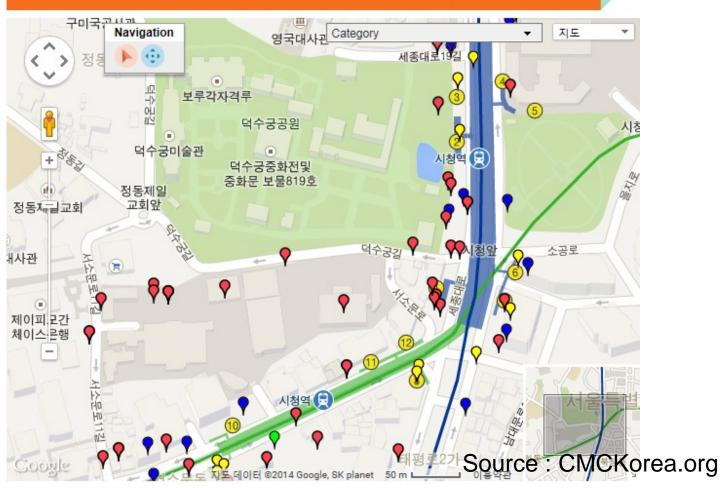


High Velocity, but Quality Concerns, Need to Support!

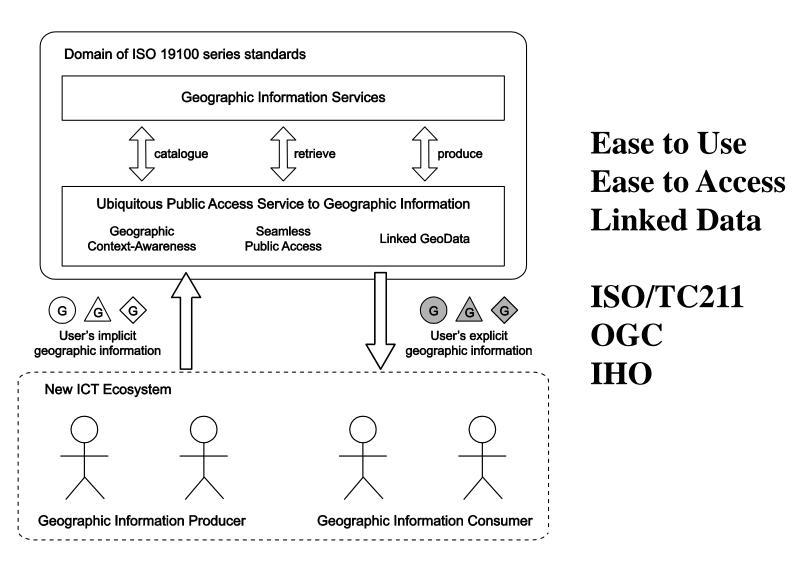


Holistic Approach



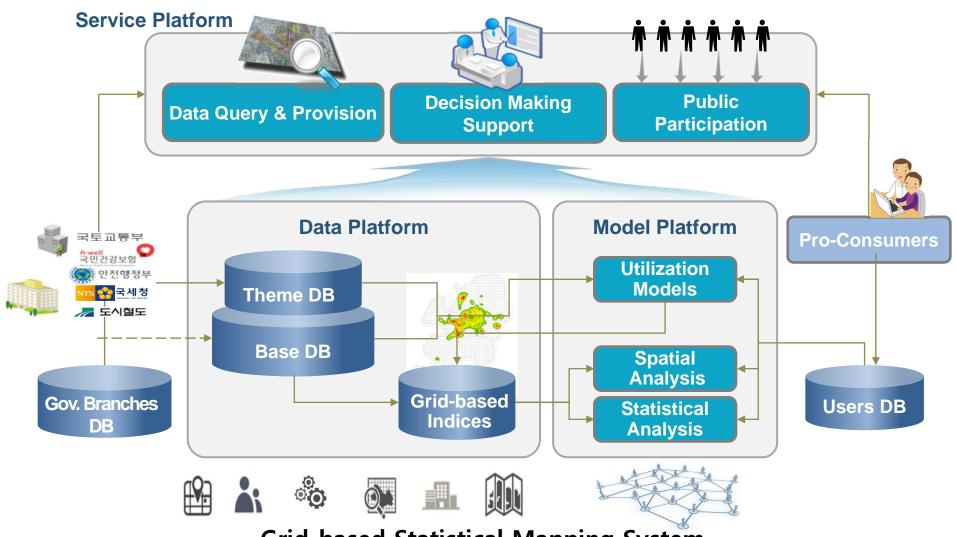


Standardisation for Connectivity



ISO 19154 GI – Ubiquitous Public Access – Reference Model

Evidence-based Decision Making



Grid-based Statistical Mapping System for Spatial Decision Making Support in Korea



Empowering Citizens' Observatory Enhancing Geo-data Connectivity

THANK YOU FOR LISTENING!